

# **Bathymetric Data Licensing**

For the NOAA Office of Coast Survey


Matt Wilson March 9, 2022 NOAA HSRP

# A "public domain" label?

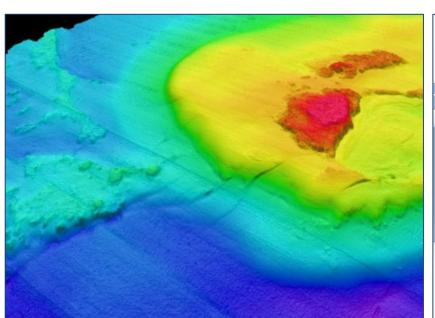
Not good enough for many users

# Apply open data licenses

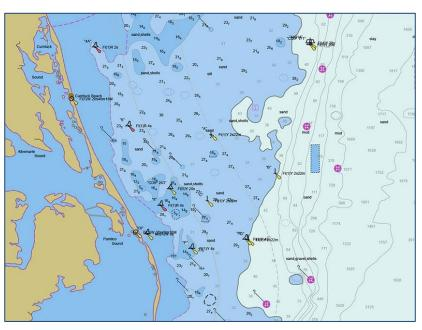
- E.g. CCO, PDDL
- A "public domain dedication"
- Legally waives copyright
- Expands data access
- Aligns with Evidence Act











**External Data** 


Research

**Products & Services** 

OCS increasingly relies on External Data—critical for meeting national and global mapping objectives



# But are there restrictions?

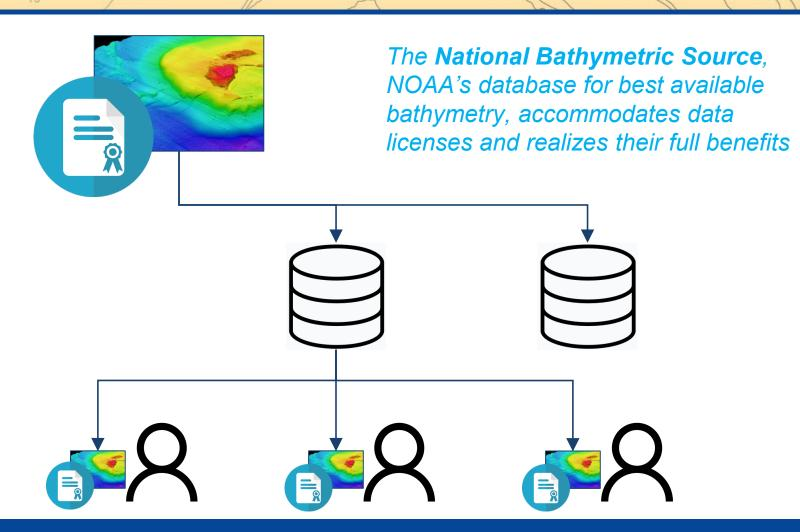




The lack of standardized data handling is one of the biggest impediments to streamlined throughput

### **Data License**


- Dataset specific
- Terms clearly defined
- Machine-readable
- Better informs users



## Recommended by:

- NOAA Data Strategy
- NOAA Science Advisory Board
- Resources.data.gov
- International Hydrographic Organization







#### ARING FOR A CLOUDY FUTURE

paring analysis-ready datasets, training researchers to d, preparing training data for machine learning, and the for agile cloud implementation and deployment

### resources.data.gov


A repository of Federal Enterprise Data Resources

H THE ASSISTANCE OF THE SAB DATA ARCHIVE AND ACCESS REQUIREMENTS WORKING GROU

### **Creative Commons Licenses**

- Well-known, internationally recognized
- Recommended for U.S. gov't data (CC0 1.0)
- Accommodates External Data scenarios

- Attribution (BY)—must give credit to provider
- NonCommercial (NC)—commercial use prohibited
- ShareAlike (SA)—products must maintain license
- NoDerivs (ND)—derivative products prohibited







# Implementation





# Thank you!

**Questions?** 

matthew.wilson@noaa.gov