


Coast Survey Updates





Hydrographic Surveys Division

CAPT Sam Greenaway CDR Briana Hillstrom

Navigation Services Division

CAPT Hector Casanova
Matt Kroll
Mike Annis
LCDR John Kidd

Marine Chart Division
Craig Winn

Coast Survey Development Laboratory
Ed Myers



Goal 1—Expand acquisition of data

The 2024 field season

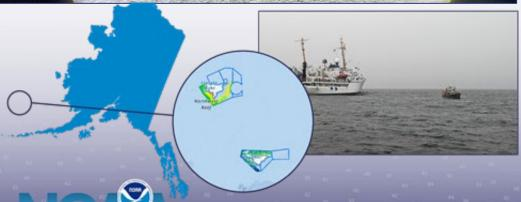


Goal 1—Expand acquisition of data

The 2024 field season

NOAA Ship Fairweather in the Pribilof Islands





The Columbia River Intertribal Fish Commission

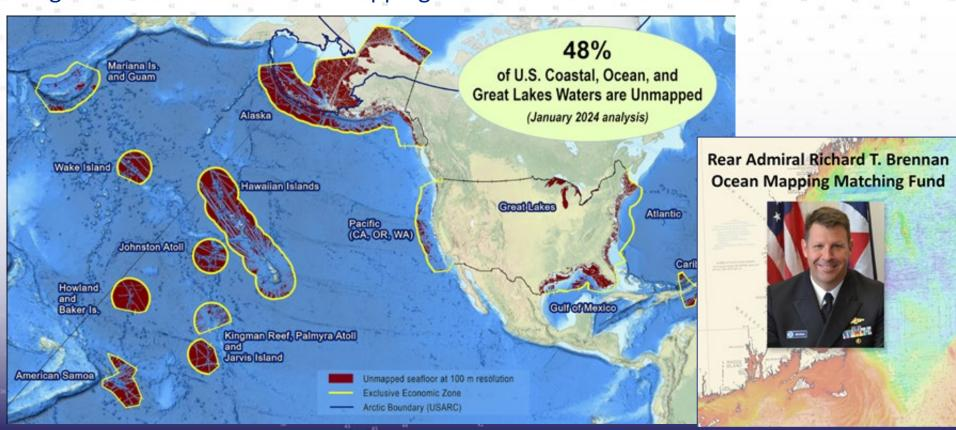




HYDROGRAPHIC SERVICES REVIEW PANEL

Goal 1—Expand acquisition of data

National Ocean Mapping, Exploration and Characterization Integrated Ocean and Coastal Mapping



Goal 2—Deliver Products and Services



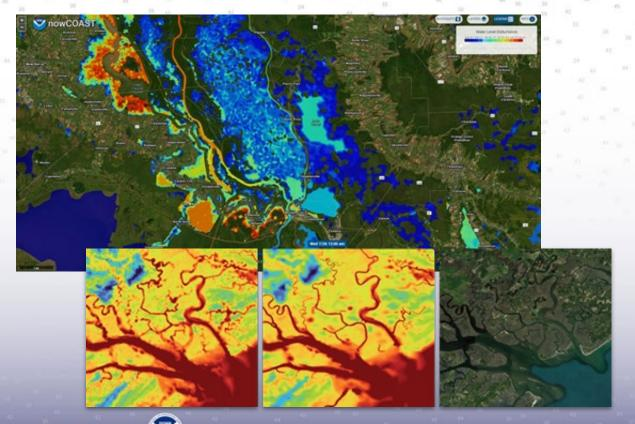
nowCOAST on display at National Weather Service Tampa Bay.





HYDROGRAPHIC SERVICES REVIEW PANEL

Goal 2—Deliver Products and Services







the tie Conford to

NOAA forecasts success at AMS 2024



States for the NOA Standard Petersing Proper and Street, Serving Ind

and the same of the same

Let werk, NOAN your members attended the SMS shows and several telephonograph facinity (MAS) Member in Selfmens to Reconstituting to religing the impacts of human scannel clouds change, among other sensest membershipping to the property of the MAS affection and exhibition, of press server or MAS affections and exhibition, of press server or the property of the property of the property of the property of the response of the property of the property of the response of the property of pro





HYDROGRAPHIC SERVICES REVIEW PANEL

Goal 3—Enhance and sustain workforce









Goal 3—Enhance and sustain workforce









Goal 4—Evolve systems and processes to accelerate product

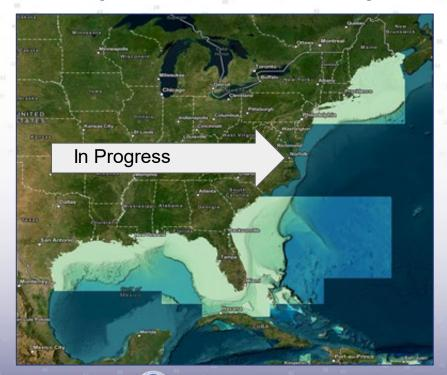
development and delivery








Goal 4—Evolve systems and processes to accelerate product development and delivery







External Engagements









Thank You!

