


## Office of Coast Survey Update

Rear Admiral Shepard M. Smith

- Thank you for your feedback
- Plan is dated January but precedes Presidential Memorandum
- Focuses on our core services
- Now available online

nauticalcharts.noaa.gov/about/ocsstrategicplan2020-2024.pdf




21 F(1)/41 12 4 Musteget Cha

- Staff working remotely
- Status:
  - Ships
  - Survey operations
    - NRTs
    - Contractors
  - Charting








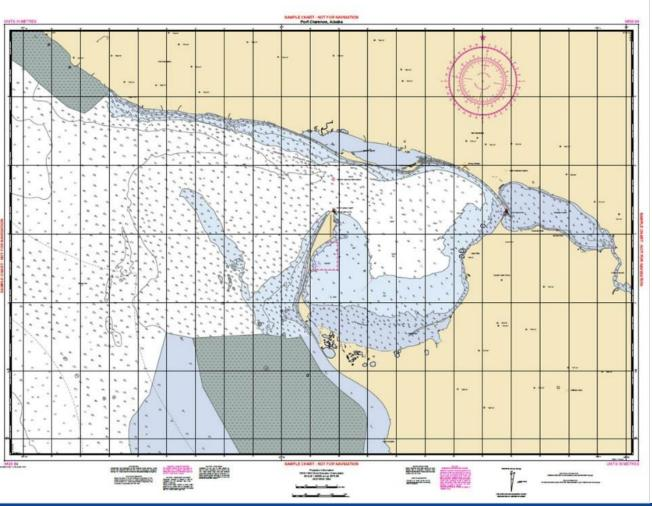


### Sunset of raster chart production



# Paper Charts without ENC Data with Hitche Constitution of the Polity State of the Poli





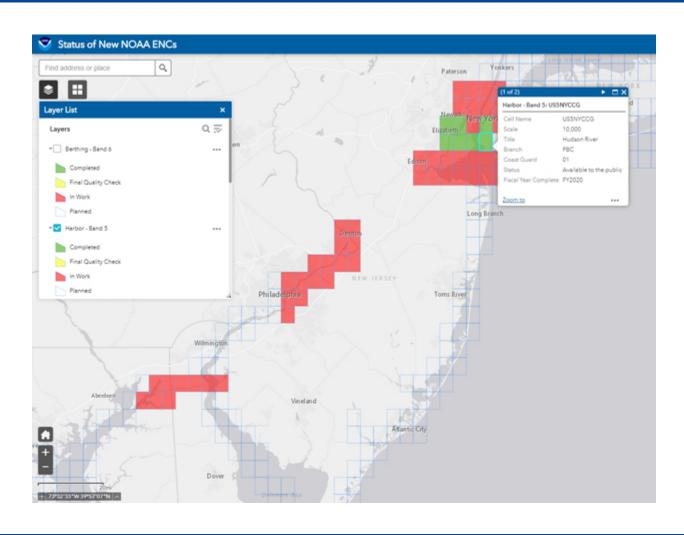
# More Information at: RITH AND HABITATION AT THE POINT LORGE 12 THE POI



#### The map viewer shows:

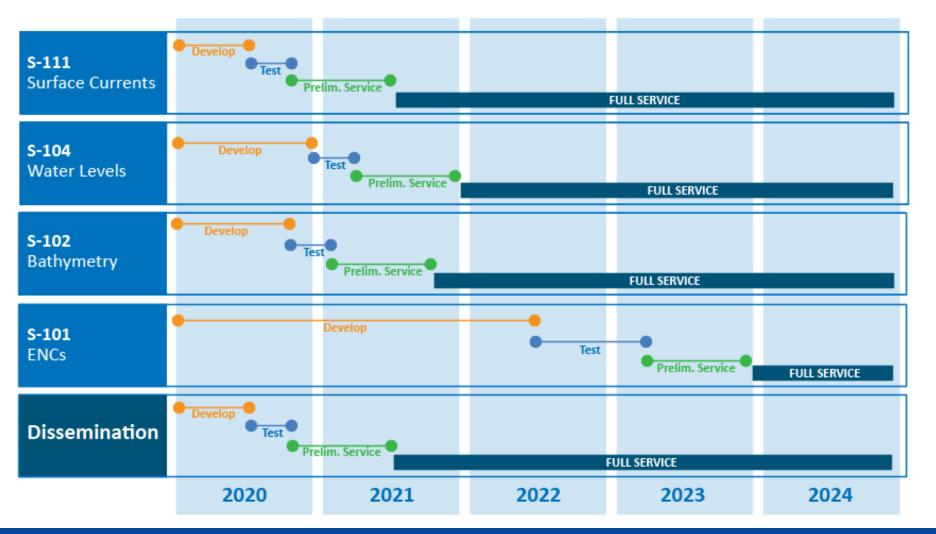
- Where new ENCs are planned
- ENCs actively being creative
- ENCs undergoing quality checks
- Completed ENCs

distribution.charts.noaa.gov/ENC/rescheme/



# NOAA-S-100 Services First Imeline







# Questions